MOST IMMEDIATE / BY FAX

F.2 (E)/2024-NDMA (MW/Weather Advisory-XXXIV) Government of Pakistan Prime Minister's Office

National Disaster Management Authority (HQ)

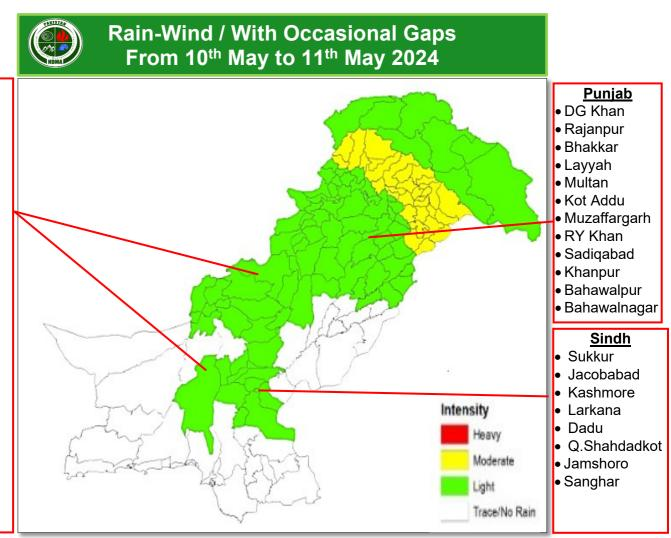
Main Murree Road Near ITP Office, Islamabad



Dated: 7 May 2024

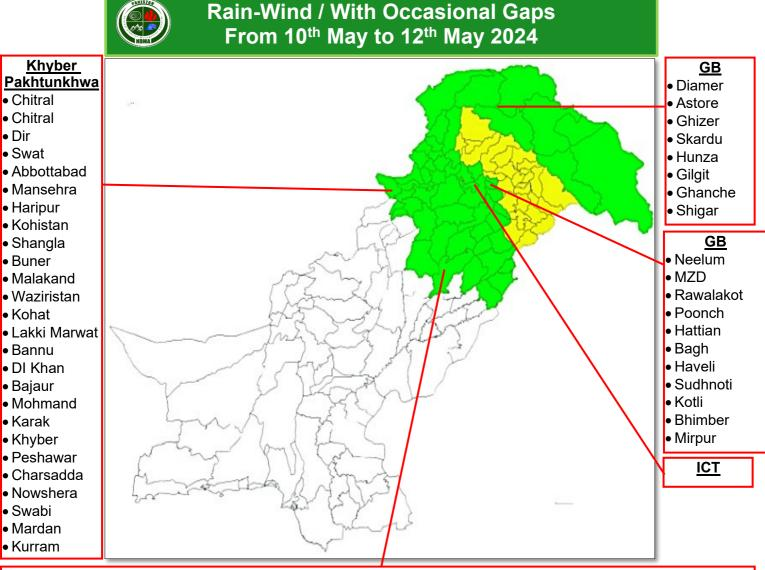
Subject: <u>DAY TEMPERATURES ARE LIKELY TO SOAR DURING THE WEEK &</u> RAIN-DUST / THUNDERSTORMS PREDICTED FROM 10TH - 12TH MAY 2024

Pakistan Meteorological Department (PMD) (*Press Release at Annex-A*) has forecasted that that the **daytime temperatures** are likely to see **light to moderate increase**, due to high pressure in the upper atmosphere in most parts of the country particularly in southern half of the country. A westerly wave is likely to enter western parts of the country from **10**th **May 2024** and likely to grip upper parts on **12**th **May 2024**. Under the influence of this weather system: -



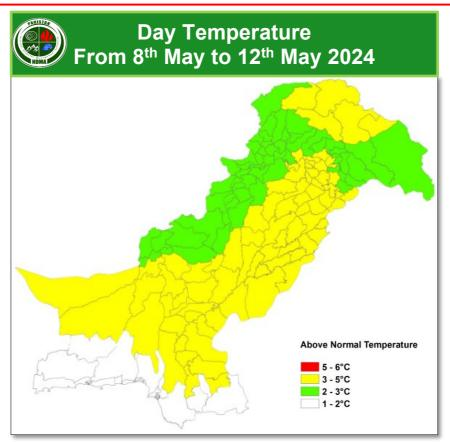
<u>Balochistan</u>

- Quetta
- Shirani
- Zhob
- Killa Saifullah
- Ziarat
- Kalat
- Khuzdar
- Kohlu
- Jhal Magsi
- Naseerabad
- Sibbi
- Barkhan
- Mastung
- Pishin
- Killa Abdullah
- Chaman
- Musa Khel
- Barkhan
- Kachhi
- Bolan



Punjab

Murree, Rawalpindi, Attock, Chakwal, Jhelum, Mandi Bahauddin, Gujrat, Gujranwala, Hafizabad, Sialkot, Narowal, Lahore, Kasur, Okara, Faisalabad, Toba Tek Singh, Jhang, Khushab, Sargodha, Mianwali, Pakpattan, Sahiwal



2. Under the influence of this weather system, following are likely impacts: -

a. KP, GB, Galiyat, Murree and State of AJ&K

- (1) Heavy Rainfall / Thunderstorms may disrupt roads during the period.
- (2) Tourists are advised to remain cautious during the spell and check weather updates before traveling.
- (3) Electricity / other utility services may get disrupted.
- (4) **Heavy Rainfall** may generate **flash flooding** in local nullahs / streams and river tributaries.
- (5) Landslides, mudslides, may lead to potential road blockages in Upper Khyber Pakhtunkhwa, Galiyat, Murree, Gilgit Baltistan and State of AJ&K.
- (6) Windstorms / Hailstorms may damage crops, loose structures, etc.
- (7) Thunderstorms to increase risk of lightning strikes.
- (8) **Farmers** are advised to remain **extra cautious** and plan agricultural activity accordingly during the spell.
- (9) **Temperatures** are likely to **drop** during the wet spell.

b. Balochistan

- (1) Heavy rainfall may cause flash flooding in local nullahs.
- (2) Hill torrents are expected in Sulaiman and the Kirthar Range.
- (3) Landslides / mudslides may lead to potential road blockages.
- (4) Windstorms / Hailstorms may damage crops, loose structures, etc.
- (5) Thunderstorms to increase risk of lightning strikes.
- (6) Electricity / other utility services may get disrupted.
- (7) **Farmers** are advised to remain **extra cautious** and plan agricultural activity accordingly during the spell.
- (8) **Temperatures** are likely to **drop** during the wet spell.

c. Punjab / Sindh / Islamabad Capital Territory

- (1) Hill torrents are expected in DG Khan and Rajanpur.
- (2) **Heavy Rainfall** may generate **flash flooding** in local nullahs / streams and river tributaries.
- (3) Windstorms / Hailstorms may damage crops, loose structures, etc.
- (4) Thunderstorms to increase risk of lightning strikes.
- (5) Electricity / other utility services may get disrupted.
- (6) Farmers are advised to remain extra cautious and plan agricultural activity accordingly during the spell.
- (7) **Tourists** are advised to **remain cautious** during the spell and check weather updates before traveling.
- (8) **Temperatures** are likely to **drop** during the wet spell.

- 3. All PDMAs / GBDMA / SDMA and ICT Administration, NHA, NH&MP, FWO, Rescue 1122, Dam Authorities, Line Departments, Ministries and Federal Agencies are required to undertake measures as per respective mandates. However, the following is to be ensured by all concerned, in addition to measures deemed appropriate as per on ground situation / requirements: -
 - Ensure round-the-clock monitoring of the situation through EOCs with regular feedback to PEOCs and NEOC.
 - b. DDMA/ District Administration are advised to relocate families to safe sites and shelters from mud houses in order to prevent casualties.
 - c. **Forewarn travelers** / **visitors** about risks posed from flooding / landslides and likely snowfall over mountains in vulnerable locations and **provide guidance and assistance** in case of emergencies through local administration, police and rescue services.
 - d. Ensure that in places where there is a high risk of urban floods, flash flooding, hill torrents and landslides emergency services, personnel and equipment (such as Rescue 1122, Fire Brigade, Ambulance and Civil Defense, among others) are available.
 - e. **Preplace necessary emergency equipment** at vulnerable / strategic locations to expedite response efforts and **complete stocking** / replenishment of stocks.
 - f. NH&MP and Traffic Police to coordinate with Law Enforcement Agencies to manage and redirect traffic from affected areas to safer areas, to prevent congestion and facilitate emergency response efforts.
 - g. NHA / Line Departments to conduct regular inspections of critical infrastructure, such as bridges and roads, to identify and address any vulnerability that may lead to structural damage during heavy rainfall.
 - h. PMD / FFD / PDMAs / PIDs to **proactively monitor nullahs** / **storm water drains**, to ensure their proper functioning and prevent blockages that may lead to inundation.
 - Ensure widespread circulation of alerts and advisories, especially in local languages, to raise awareness and sensitize travelers / tourists and local communities in at-risk / vulnerable areas.
 - j. Coordinate with relevant departments to secure loose structures such as electrical poles, solar panels, hoardings and under-construction buildings to mitigate potential damages from dust-wind / thunderstorms.
 - k. Conduct mass public awareness campaigns to educate residents and travelers in vulnerable areas about the risks of flash flooding / landslides / avalanche / blizzard and take precautionary measures.
 - I. Advise general public to seek shelter in safe areas, such as sturdy buildings or underground structures during dust-wind / hail-thunderstorms and avoid objects that pose a risk of falling / being struck by lightning.

- m. **Strengthen coordination** among all **relevant departments** and agencies to facilitate timely **sharing of information** and resources during emergency situations.
- n. **Establish reliable communication channels** with local communities to provide timely updates, instructions and emergency contact information.
- o. Advise farmers to take necessary mitigative and precautionary measures to safeguard their crops through timely harvesting, safe storage or any other precaution from adverse effects of dust-wind-thunderstorms / hailstorms and likely drop in temperatures.
- p. Special measures may be undertaken in vulnerable areas against forecasted light to moderate increase in daytime temperatures.
- q. Share daily / routine updates with NDMA in case of any eventuality.
- 3. <u>Press Information Department Only</u>. With the request to ensure wider circulation and public awareness.
- 4. Forwarded for information / necessary action, please.

(Hammad Sadiq Rana)
Director (Response)

Tel No: 051-9087128 Fax No: 051-9030729

(DISTRIBUTION LIST ATTACHED)

DISTRIBUTION LIST

To: Secretary, Ministry of Interior, Islamabad

Secretary, Ministry of National Health Services, Regulation & Coordination, Islamabad

Secretary, Ministry of Information & Broadcasting, Islamabad

Secretary, Ministry of Climate Change, Islamabad

Secretary, Ministry of Communications, Islamabad

Secretary, Ministry of Water Resources, Islamabad

Secretary, Ministry of National Food Security & Research, Islamabad

Secretary, Ministry of Energy, Islamabad

Secretary, Aviation Division, Islamabad

Chief Secretary, Government of Balochistan, Quetta

Chief Secretary, Government of Khyber Pakhtunkhwa, Peshawar

Chief Secretary, Government of Punjab, Lahore

Chief Secretary, Government of Sindh, Karachi

Chief Secretary, Government of Gilgit Baltistan, Gilgit

Chief Secretary, State of AJ&K, Muzaffarabad

Director General, Pakistan Meteorological Department, Islamabad

Director General, Pakistan Civil Aviation Authority, Karachi

Chairman, Federal Flood Commission (FFC), Islamabad Chairman,

National Highway Authority (NHA), Islamabad

Chairman, WAPDA, Lahore

General Manager, Tarbela Dam Authority

General Manager, Mangla Dam Authority

Director General, PDMA Balochistan, Quetta

Director General, PDMA Khyber Pakhtunkhwa, Peshawar

Director General, PDMA Punjab, Lahore

Director General, PDMA Sindh, Karachi

Director General, GBDMA, Gilgit

Director General, SDMA, Muzaffarabad

Chief Commissioner, Islamabad Capital Territory

Deputy Commissioner, Islamabad Capital Territory

Principal Information Officer, Press Information Department, Islamabad

Headquarters, Frontier Works Organization (FWO), Rawalpindi

Headquarters, National Highways & Motorway Police, Islamabad

Headquarters, National Electric Power Regulatory Authority, Islamabad

Headquarters, National Transmission & Dispatch Company (NTDC), Islamabad

Headquarters, Pakistan Railways, Lahore

Cc: Secretary to Prime Minister, Prime Minister's Office, Islamabad

Secretary, Cabinet Division, Islamabad

Joint Crises Management Cell, Joint Staff Headquarters, Chaklala Cantt

Military Operations Directorate (MO-4), General Headquarters, Rawalpindi Cantt

ACNS (Operations), Naval Headquarters, Islamabad

ACAS (Operations), Air Headquarters, Islamabad

Headquarters, Pakistan Maritime Security Agency (PMSA), Karachi

Headquarters, Pakistan Coast Guards (PCG), Karachi

PMD PRESS RELEASE



Press Release:

Government of Pakistan Ministry of Aviation (Aviation Division) Pakistan Meteorological Department Sector: H-8/2, Islamabad.

NWFC-5(10A)/2017/74

Date: 07th May, 2024 Time: 12:15 PST

<u>Day temperatures are likely to soar during the week</u> Rain-duststorm/thunderstorm predicted during the weekend

Met Office informed that the day temperatures are likely to increase due to high pressure in the upper atmosphere in most parts of the country particularly in southern half of the country. A westerly wave is likely to enter western parts of the country on 10th May (evening/night) and likely to grip upper parts on 11th May. Under the influence of this weather system:

Balochistan: Day temperatures are likely to remain 03-05°C above normal from 08th to 10th May. Rainduststorm/thunderstorm is expected in Quetta, Zhob, Ziarat, Barkhan, Kalat, Khuzdar, Qilla Saifullah, Kohlu and Mastung on 10th (evening/night) and 11th May. Duststorm/thunsrestorm is also expected in Kharan, Chagi and Panjgur during the period.

Khyber Pakhtunkhwa: Day temperatures are likely to remain 02-03°C above normal from <u>08th to 10th May.</u> Rainduststorm/thunderstorm is expected in Chitral, Dir, Swat, Abbottabad, Mansehra, Haripur, Kohistan, Shangla, Buner, Malakand, Waziristan, Kohat, Lakki Marwat, Bannu, Dera Ismail Khan, Bajaur, Mohmand, Karak, Khyber, Peshawar, Charsadda, Nowshera, Swabi, Mardan and Kurram from <u>10th (night) to 12th May (morning)</u>. Hailstorm is also expected at isolated places during the period.

Gilgit-Baltistan/Kashmir: Day temperatures are likely to remain 03-05°C above normal from 08th to 10th May. Rainwind/thunderstorm is expected in Gilgit-Baltistan (Diamir, Astore, Ghizer, Skardu, Hunza, Gilgit, Ghanche, Shigar), Kashmir (Neelum valley, Muzaffarabad, Rawalakot, Poonch, Hattian, Bagh, Haveli, Sudhanoti, Kotli, Bhimber, Mirpur) on 11th and 12th May.

Punjab/Islamabad: Day temperatures are likely to remain 03-05°C above normal from 08th to 10th May. Rain-duststorm/thunderstorm is expected in Murree, Galliyat, Islamabad/Rawalpindi, Attock, Chakwal, Jhelum, Mandi Bahauddin, Gujrat, Gujranwala, Hafizabad, Sialkot, Narowal, Lahore, Kasur, Okara, Faisalabad, Toba Tek Singh, Jhang, Khushab, Sargodha, Mianwali, Pakpattan and Sahiwal from 10th (night) to 12th May. While, in Dera Ghazi Khan, Rajanpur, Bhakkar, Layyah, Multan, Kot Addu, Muzaffargarh, Rahim Yar Khan, Sadiqabad, Khanpur, Bahawalpur and Bahawalnagar on 10th and 11th May. Hailstorm is also expected at isolated places during the period.

Sindh: Day temperatures are likely to remain 03-05°C above normal from 08th to 10th May. Dust-thunderstorm/ rain is expected in Sukkur, Jacobabad, Kashmore, Larkana, Dadu, Qambar Shahdad Kot, Jamshoro and Sanghar on 10th (night) and 11th May.

Possible Impacts and advises:

- The farmers are advised to manage the watering of crops and wheat harvesting accordingly.
- General public is advised to avoid unnecessary exposure to direct sunlight.
- Windstorm/hailstorm and lightning may affect daily routines, standing crops, loose structures like electric
 poles, vehicles and solar panels etc during the period.
- Soaring temperatures conditions are likely to subside during the wet days.

Note: All concerned authorities are advised to remain "ALERT" and take necessary measures to avoid any untoward situation during the forecast period.

For latest weather updates please visit: https://www.pmd.gov.pk/en/

Distributions:

- MS to PM, Islamabad
- PS to Minister for Aviation Division
- 3. Secretary Aviation Division
- Chief Sec Punjab, KP, GB, Kashmir, Balochistan & Sindh
- Secretary Irrigation Punjab, KP, GB, Kashmir, Balochistan & Sindh
- 6. Secretary Agriculture Punjab, KP, GB, Kashmir, Balochistan & Sindh
- Chairman NDMA
- Chairman NHA
- IG Motorways
- 10. DG's PDMA & SDMA
- 11. Secretary MOCC & Water Resources.
- 12. Secretary National Food Security and Research
- Chairman FFC & IRSA
- 14. Director to Minister for MOCC
- 15. Chief Commissioner Islamabad
- Commissioner Rawalpindi
- 17. Rescue 1122.
- 18. Directors RMC's & Electronic and Print Media.

Spokesperson

Page 8 of 9

PMD PRESS RELEASE (URDU)



Government of Pakistan

Ministry of Aviation (Aviation Division)
Pakistan Meteorological Department
Sector: H-8/2, Islamabad.

NWFC-5(10A)/2017/74

2224

Date: May 07th, 2024 Time: 12:15 PST

<u> تخت</u>ے دوران دن کے درجہ حرات شراضافے کا امکان۔ ویک اینڈ کے دوران گردآلود ہوائی آلآئد می اجھڑ چلنے ادر گرج چک کے ساتھ بار شول کی پینگلوئی

تھکہ موسمیات کے مطابق فضایص ہوائے نے یادود باؤ کے باعث ملک کے بیشتر علاقول خصوصا جنوبی علاقول میں دن کے درجہ حرات میں اضافے کاامکان۔ایک مغربی امر 10 مگن (شام /رات) کو ملک کے مغربی حصول میں داخل ہوئے کا امکان ہےاور 11 مگن کو بلائی علاقوں کو اپنی اپیٹ میں لے گی۔جس کے باعث:

بلوچتان: 10 (شام /مات)اور 11 می کروز 80 ہے 10 می کے دوران دن کاور جہ ترارت 80 ہے 505 مری سیفی کریڈ معمول سے زیادہ سیف اللہ، کوبلو، مستونگ میں گردآلود ہوائیں اللہ عی اجھڑ چلنے اور گرج چیک کے ساتھ بارش کا امکان۔اس دوران خاران، جاغی اور چھورش گردآلود ہوائیں اللہ عی اجھڑ چلنے کی بھی توقع۔

فیر پختو تولاد الرامت) سے 12 می کے دوران 20 سے 10 می کے دوران دن کا درجہ ترارت 20 سے 303 کری سین کرچ معمول سے زیادہ رہنے کا امکان۔ پتر آل، دیرے سوات ایب آباد، مانسہرہ، ہری اپور، کو میں معمول سے زیادہ رہنے کا امکان۔ پتر آل، دیرے سوائی، مر دان اور کرم میں گردآلودہوائیں اآئد می اجھڑ پلنے اور گرن چیک کے اپری انسان، کوباٹ کی میں اور تاریخ بھی اور گرن چیک کے بارش کا امکان سائل دوران چند مقال میں اگر کی بھی اور تھی۔

گلت بلتستان / تشمیر: 11 اور 12 می کے روز 98 سے 10 می کے دوران دن کا درجہ خرارت <mark>03 سے 50 فرکری سین کریڈ معمول سے زیدہ</mark> دینے کا مکان۔ گلت بلتستان (دیابیر، اسٹور، غذر، اسکردو، جنزو، گلت، گ شجے، شکر)، تشمیر (وادی نیلم، مظفر آباد، راولا کوٹ، یو نیچے، بلیال، ہاخ، حو بلی، سد صنوتی، کو قلی، تجمیر، میریور) میں تیز، مواؤل اور گرج چیک کے ساتھ سے ہارش کا امکان۔

مناب المعام آباد: 10 (رامت) کے گئی گئے دوران 20 می کے دوران دن کاور جہ حرارت 30 می 50 کری سین گریڈ معول نے زیدہ بہتے کا امکان میں کی گئیات، اسلام آباد اراولینڈی انگ، پکوال، جہلم، منڈی بہاقالدین، گرات، گو جرائوالد، حافظ آباد، سیالکوٹ، نارووال، الاہور، قصور، اوکاڑہ، فیصل آباد، ٹوبہ لیک سیکے، جوشک، خوشاب، سرگود حا، میانوالی، پاکیتن اور ساہیوال بیس گروآلود ہوا کی آبادہ کی انگری جہلے اور گرج چیک کے ساتھ بارش کا امکان۔ اس دوران چھ مقلات پر ثالہ باری کی بھی توقع۔ جبکہ 10 اور 11 می کوڈ پروغازی خان، راجن پور، جبکر دلیہ، ملتان، کوٹ اور، مظفر گڑھ، رہم بارش کا امکان۔
بہاد پادراوار بہاونگر میں آند می انجر بارش کا امکان۔

سعہ ہے: 10 (رامت) اور 11 می کو 18 سے 10 می کے دوران دن کادر جہ ترارت 03 <u>سی کی کریڈ معمول سے زیدہ ر</u>ہتے کا امکان۔ سکھر ، جیکب آباد ، سط مور داڑ کانہ ، داد و، قمیر شہداد کوٹ ، جامشور وادر ساتھ شریع کرداکود ہوائی آلکہ شی چلنے اور کرج چک کے ساتھ بکلی بارش کا امکان۔

مكذا (المتعادراطيا لمحاجدات)

- كسان عفرات لهي ضلول كويالى ديين كے معولات اور خصوصاً كندم كى كتائى كے ها قول على موسم كورد نظر د كلتے ہوئے است معولات ترتيب ديرا
 - · موام كرى عيادك ليامتيا في تدايير التياركريد
- آئد حی اجگزا الدیدی اگریج چکسادر تیزیدش کے باعث دوز مروک معولات متاثر، کھڑی فعلوں، کزور انفراسٹر کچر (کل کے تھے، گاڑیوں سوار بینل وغیر و) کونتسان کاائدیشر۔
 - بدش کے باعث دان کے درجہ حرات ش کی کا امکان۔

الم معالمة الدرون كواكردوران "الرف" ريخ كالدائي بالى بعالى ب- الدائر ين معلوات ك الدائر المائر بالرف " من كواكردوران "الرف " ريخ كالدائرة والمائل بالمائد الدائر والمائل المائد المائد

Distributions:

- 1. MS to PM, Islamabad
- PS to Minister for Aviation Division
- Secretary Aviation Division
- . Chief Sec Punjab, KP, GB, Kashmir, Balochistan & Sindh
- 5. Secretary Irrigation Punjab, KP, GB, Kashmir, Balochistan & Sindh
- Secretary Agriculture Punjab, KP, GB, Kashmir, Balochistan & Sindh
- Chairman NDMA
- Chairman NHA
- 9. IG Motorways
- 10. DG's PDMA & SDMA
- 11. Secretary MOCC & Water Resources.
- 12. Secretary National Food Security and Research
- 13. Chairman FFC & IRSA
- 14. Director to Minister for MOCC
- 15. Chief Commissioner Islamabad
- Commissioner Rawalpindi
- 17. Rescue 1122
- 18. Directors RMC's & Electronic and Print Media.

ترجمان(محكمه موسميات)

